ILLEGAL MINING MAPPER

SANSA 2019 Earth Observation Challenge

Gabrielle Denner

Remote Sensing Geologist
Council for Geoscience





THE PROBLEM

There is no reliable illegal mining monitoring system in South Africa

GOLD

- R14.4bn lost per year
- SARS
- National Treasury





SAFETY & ENVIRONMENT

- Water
- Mercury pollution
- Physical Hazards
- Communities



THE PROBLEM





Canal at Florida

A) Built by CGS for DMR – destroyed by illegal miners

Illegal mining at van Ryn

- B) Old mine workings reopened
- C) Village created on site

THE SOLUTION

- Illegal mining monitoring system
 - High-resolution satellite imagery
 - RadarSAT-2
 - Worldview-3
 - Process
 - Finding patterns and anomalies in the data
 - Machine learning
 - Deep learning
 - Maps
 - Active intelligence
 - Near Real Time Alerts



PRIMARY - Management of gold resources

- Spatial and temporal patterns
- High risk zones and greatest rate of gold loss




Development locally expand globally

SECONDARY – Effects of illegal mining management

- Security
- Municipalities
- Research
- Water & Environment

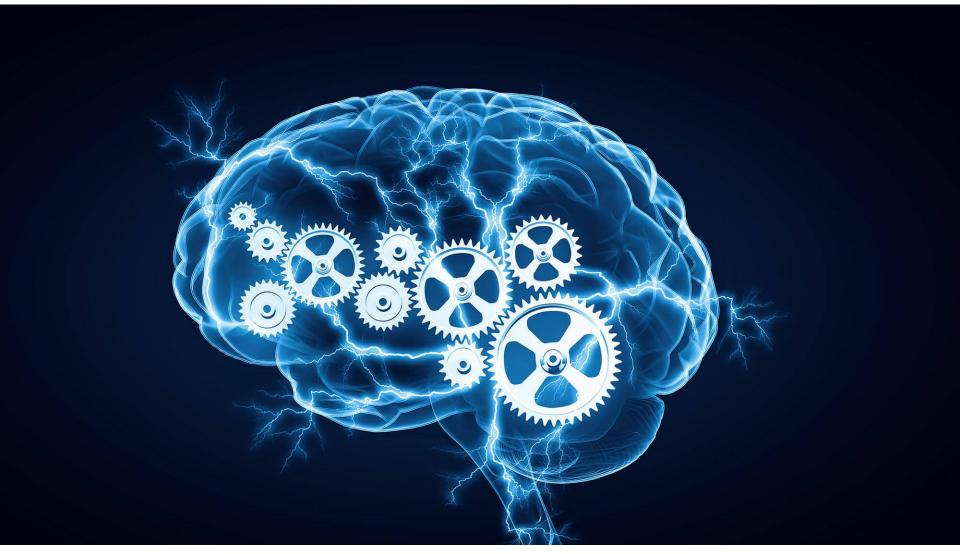




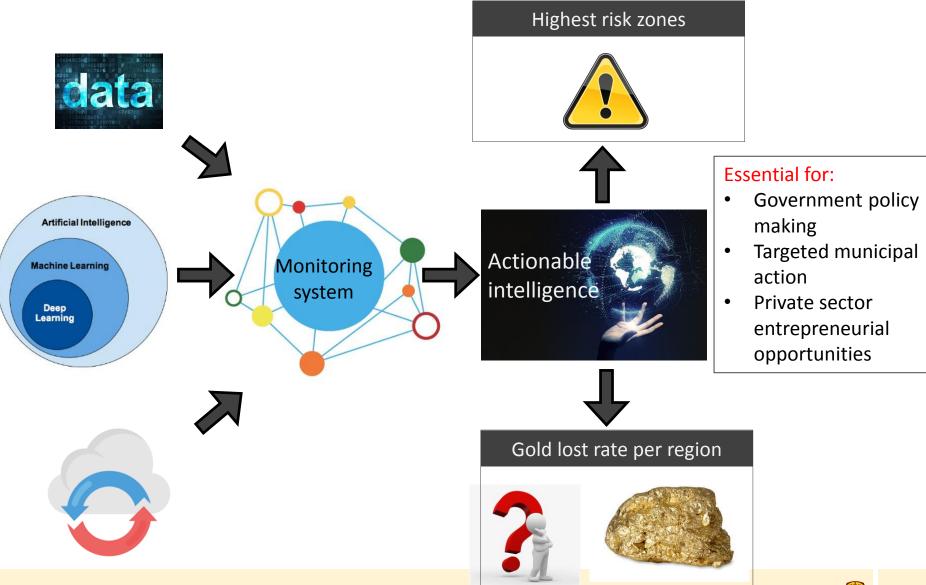


Entrepreneurial opportunities

True value: Business and Environmental Intelligence



BUSINESS MODEL



OUR KEY TEAM MEMBERS

Mine water experts



Dr Henk Coetzee



Dr Viswanath Vadapalli

GIS, spatial analyst and database expert



Dr Chiedza Musekiwa

Al expert

Dr Emmanuel Sakala



learning and remote sensing expert

Machine





OUR ADVANTAGE

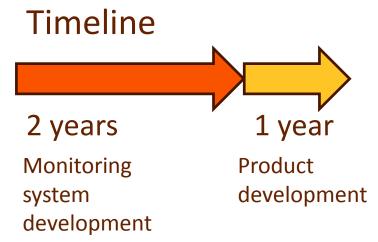
Team

- Experience
- Interdisciplinary ability



FUNDING NEEDS AND TIMELINE

- EO data
- Cloud infrastructure
- Product development
- Marketing



CONTACT INFO

Gabrielle Denner

Geophysics & Remote Sensing

Tel: +27 (0)12 841 1127

Email: gdenner@geoscience.org.za | Website: http://www.geoscience.org.za

280 Pretoria Street, Silverton, Pretoria, South Africa, 0184

Private Bag X112, Pretoria, South Africa, 0001



THANK YOU